

73 Parks. 125,000 acres. 1,250 miles of trails. 55 miles of shoreline. Serving 2.8 million people in Alameda and Contra Costa counties.

San Francisco Bay Area.





EBRPD Supports and Contributes to the United Nations 17 Sustainable Development Goals





COVID-19 Pandemic County Health Response Parks Are Essential



3 GOOD HEALTH
AND WELL-BEING



17 PARTNERSHIPS FOR THE GOALS





County Health Officers and EBRPD - Public Service Announcements

Keeping Public Safe Parks Are Essential





East Bay Regional Park District

For Immediate Release: Thursday, April 23, 2020 Contact: Public Information Supervisor Dave Mason (510) 544-2217

Park District Asks Visitors to Carry Cloth Face Coverings in Parks, Wear When Within Six Feet of Others

Local Health Agencies Issue New "Cover Your Face" Orders



Thursday, April 23, 2020 (Oakland, CA) — On Friday, April 17, 2020, a "Cover Your Face" order was issued for five Bay Area counties — San Francisco, San Mateo, Marin, Contra Costa, and Alameda — asking the public to carry cloth face coverings and wear them when within six feet of others, including when hiking, running, and biking.

The new order recommends that all people engaged in outdoor recreation "bring a Face Covering and wear that Face Covering in circumstances where it is difficult to maintain compliance with social distancing requirements, and that they carry the Face Covering in a visible and readily accessible location, such as around the covering of the covering o





3 GOOD HEALTH AND WELL-BEING





Keeping Staff Safe Parks Are Essential



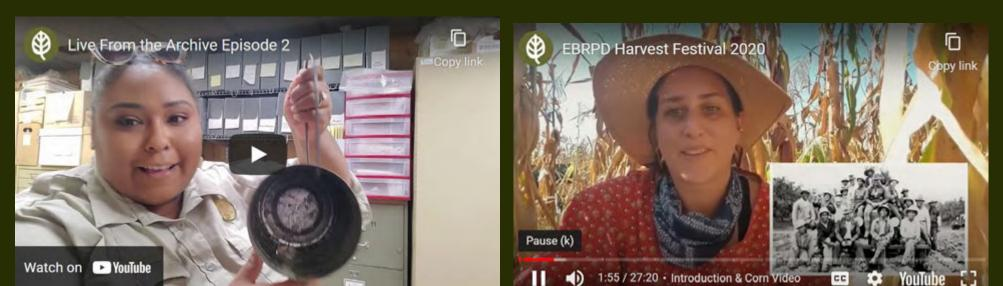


3 GOOD HEALTH AND WELL-BEING





Conducting Digital Programs



4 QUALITY FOLICATION



Digital Learning served 861,652 people using 1,212 virtual programs, 200 videos shared on YouTube, Facebook, Instagram.

Virtual Fitness served 2,400 people keeping healthy in community doing Tai Chi, Zumba, and Stretching exercises regularly together.





4 QUALITY EDUCATION

Del Valle Visitor CenterDel Valle Regional Park, Livermore

Hazel-Atlas Mine, Black Diamond Mines Regional Preserve, Antioch








Opened Two New Shoreline Parks







Judge John Sutter Regional Shoreline Oakland




Dumbarton Quarry Campground on the Bay Fremont



Restored Habitats and Trails in Two Public Access Areas

Bay Point Regional ShorelineServing Bay Point, Pittsburg, Antioch



Albany Beach & San Francisco Bay Trail Serving Albany, Berkeley, El Cerrito, Emeryville, Oakland, Richmond



Restoration and

Public Access Project





SUSTAINABLE CITIES AND COMMUNITIES



14 LIFE BELOW WATER



15 LIFE ON LAND



Celebrated UN International Day of Peace September 18, 2021



PEACE, JUSTICE AND STRONG INSTITUTIONS





Established in Concord:

Thurgood Marshall Regional Park — Home of the Port Chicago 50

Named after First Black Supreme Court Justice
Thurgood Marshall and Port Chicago 50

n Tuesday, June 1, 2021, the Park District Board of Directors officially named the new regional park at the former Concord Naval Weapons Station "Thurgood Marshall Regional Park – Home of the Port Chicago 50."

The naming recognizes the service and bravery of the young African American sailors who served their country, both by serving in the US Military during WWII, and also by standing up to the US Military's

racially discriminatory policies of the day. Their courage, and the advocacy of NAACP attorney Thurgood Marshall on their behalf, ultimately led to the desegregation of the military and changed the course of history.

On July 17, 1944, over 5,000 tons of munitions exploded at Port Chicago Naval Magazine, killing 320 mostly enlisted African American sailors. At the time, sailors were segregated and only African Americans loaded the munitions onto the ships.

The surviving sailors were ordered to return to work loading munitions at the Mare Island Naval Shipyard under continued unsafe working conditions and inadequate training. Fifty of the sailors, in an act of protest against the discriminatory policies of the segregated Navy, refused to return to work and were charged with mutiny and ultimately dishonorably discharged.

Thurgood

Marshall

The plan for the newly named park includes a joint visitor center with the National Park Service highlighting the history of the Port Chicago Naval Magazine National Memorial and Diablo Valley, along with staging areas, and several miles of recreational trails for hiking, biking, and nature viewing. The Park District is partnering with the National Park Service on the future visitor center in the park where the Port Chicago Disaster story will be told, along with stories of the land, including its military, agricultural,

and natural history, and stories of the Chupcan people who lived there. Federal and state funding are needed to build the joint visitor center at the new 2,500-acre park.

The Park District is currently designing road improvements and plans to open a portion of the park, south of Bailey Road, within the next two to three years.



Sailors marching at Mare Island, Photo courtesy NPS


16 PEACE, JUSTICE AND STRONG INSTITUTIONS

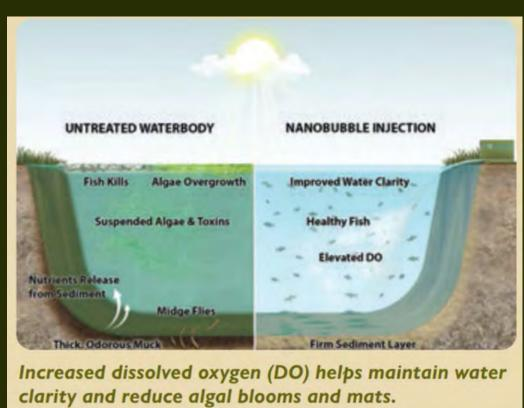






Monitoring and Protecting Water Quality





Installation of oxygenation system at Lake Anza, Berkeley

6 CLEAN WATER AND SANITATION



9 INDUSTRY, INNOVATION AND INFRASTRUCTURE



13 CLIMATE ACTION





Monitoring and Managing Tree Die-Off in Parks

Site Visit in September 2021 by California Natural Resources Agency Deputy Director **Jessica Morse**





13 CLIMATE







Responding to Wildfire Emergencies and Providing Wildfire Mutual Aid



13 CLIMATE ACTION





