

Roddy Ranch Golf Course acquired by Park District in 2018

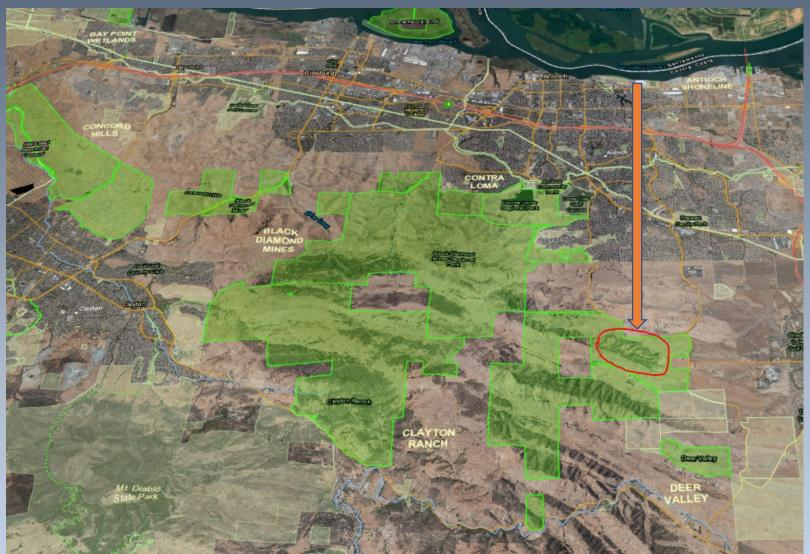
A partnership with Habitat Conservancy:

- Located in the City of Antioch
- 260 acres of former golf course
- Key piece of larger 3,500-acre
 Regional Preserve --"Deer Valley"
- Open golf course first to public access and habitat restoration
- Restoration Design Group and Nomad Ecology as consultants





Critical open space in East Contra Costa County



Part of the expanding Park District network in Contra Costa County:

- I. Concord Hills
- 2. Black Diamond Mines (LUPA being prepared)
- 3. More Habitat Conservancy acquisitions to come in East County



What's on the site today







- 1. 2. 3
- 1. Cement golf cart paths
- 2. Irrigation and stormwater ponds
- 3. Parking lot for future staging area



What's on the site today







What's on the site today – Great Views







Park Planning—Public Input

- PAC #1: Project Initiation
- Stakeholder interviews (Save Mt. Diablo, City of Antioch)
- Community engagement events
- PAC #2: review of park alternatives
- PAC #3: selected park alternative
- Plan adoption events and meetings



Park Planning – Next Steps



- Existing Conditions reports
- Project web page
- Stakeholder interviews
- Alternatives
- Planning period: 12-18 months



Part of a trend of golf course conversions

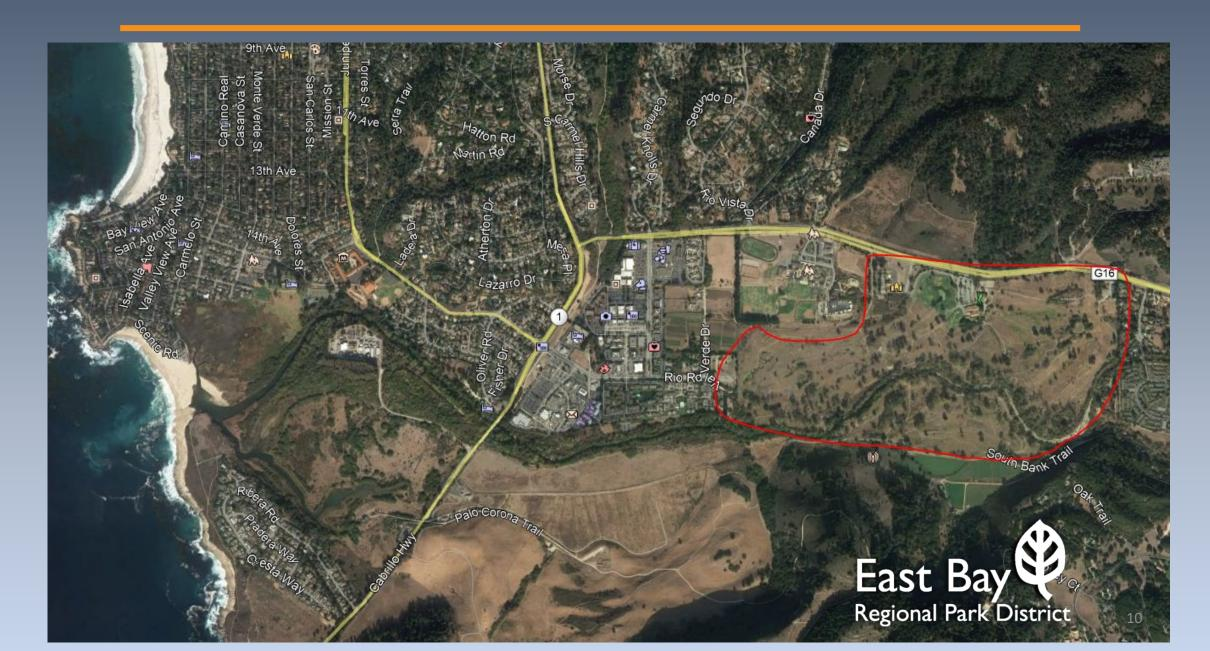
Trust for Public Land reports that 800 golf courses have closed in past decade.

Twenty have been converted to other uses, and ten are public parks.

Golf Course to Parks	State
Stockton	California
San Geronimo Valley (Marin Cnty)	California
Carmel Valley	California
Santa Barbara	California
Portland	Oregon
Detroit	Michigan



Palo Corona Regional Park – Monterey Peninsula Regional Park District



Palo Corona Regional Park – Monterey Peninsula Regional Park District

PREFERRED ALTERNATIVE



Figure 14: Rancho Cañada Unit Preferred Alternative Illustrative Plan

Half of course open now as parkland

300 space parking lot

Club houses for rentals

Rancho Canada GC:

185 acres

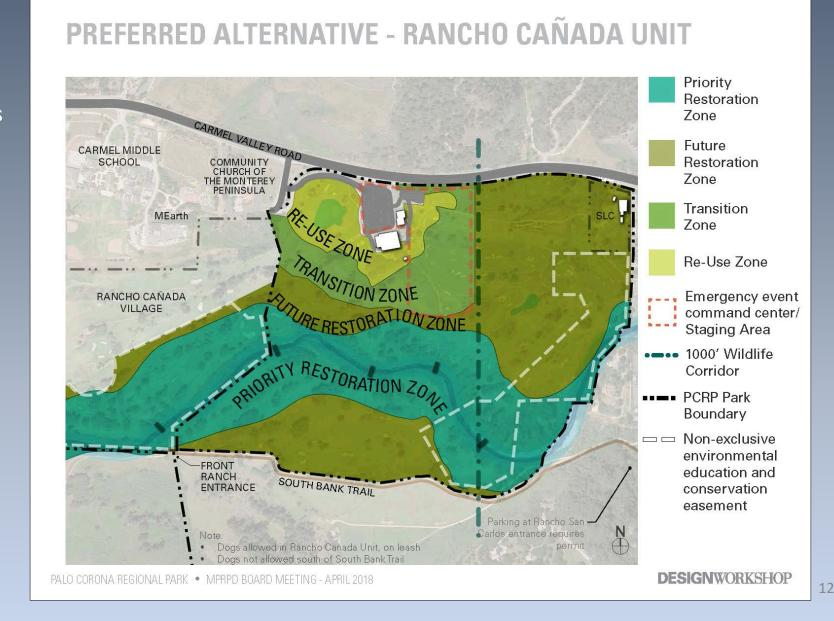
36 holes

Provides staging and unlimited public access to larger wilderness park to the south.



Palo Corona Regional Park – Monterey Peninsula Regional Park District

- Preparing Habitat Restoration
 Plan now
- Emphasis on wildlife corridors, connecting different ecosystems
- Carmel Middle School will do habitat projects with MEarth non- profit
- Native plant test plots





U.C. Santa Barbara – Ocean Meadows Golf Course conversion



- 100-acre restoration at north side of Campus
- 40-acres are wetland restoration
- Trust for Public land acquired and transferred to UCSB.
- Restoration plan takes16 different funders!



U.C. Santa Barbara – Ocean Meadows Golf Course conversion



Community Opportunities:

- Monthly volunteer plantings
- Saturday Tree Plantings
- Thursday Green house seedling transplanting
- Group volunteer events
- Photo and wildlife spotting site
- UCSB Student interns

200,000 plants in two years!



